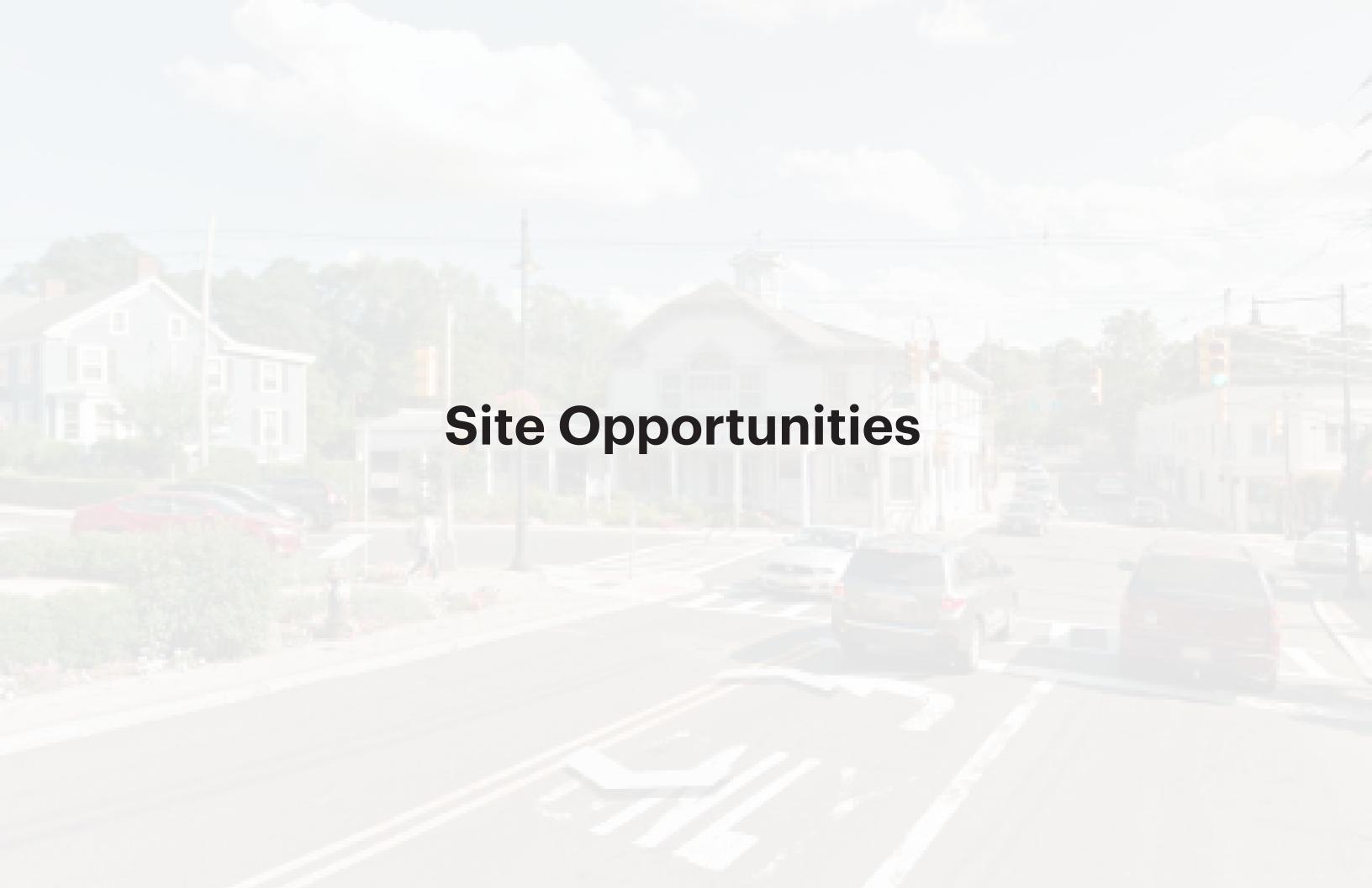


### Agenda

- 1. Site Opportunities
- 2. Historic Bernardsville & Project Precedent
- 3. Proposed Design





- Maintain a vista from Minebrook Road and train station
- Create a point of arrival traveling north on Mt. Airy Road
- Get parking entry off Mt. Airy Road
- Provide discreet off-street loading to improve Mt. Airy Road pedestrian experience
- Maintain Palmer Building as historic memory and terminus of Anderson Hill Road
- Fix dangerous pedestrian condition at Palmer Building corner
- Expand and activate streetscape along south side of Morristown Road
- Complete the retail triangle of Olcott Square
- Create a signature town center building on Olcott Square



- Maintain a vista from Minebrook Road and train station
- Create a point of arrival traveling north on Mt. Airy Road
- Get parking entry off Mt. Airy Road
- Provide discreet off-street loading to improve Mt. Airy Road pedestrian experience
- Maintain Palmer Building as historic memory and terminus of Anderson Hill Road
- Fix dangerous pedestrian condition at Palmer Building corner
- Expand and activate streetscape along south side of Morristown Road
- Complete the retail triangle of Olcott Square
- Create a signature town center building on Olcott Square



- Maintain a vista from Minebrook Road and train station
- Create a point of arrival traveling north on Mt. Airy Road
- Get parking entry off Mt. Airy Road
- Provide discreet off-street loading to improve Mt. Airy Road pedestrian experience
- Maintain Palmer Building as historic memory and terminus of Anderson Hill Road
- Fix dangerous pedestrian condition at Palmer Building corner
- Expand and activate streetscape along south side of Morristown Road
- Complete the retail triangle of Olcott Square
- Create a signature town center building on Olcott Square




- Maintain a vista from Minebrook Road and train station
- Create a point of arrival traveling north on Mt. Airy Road
- Get parking entry off Mt. Airy Road
- Provide discreet off-street loading to improve Mt. Airy Road pedestrian experience
- Maintain Palmer Building as historic memory and terminus of Anderson Hill Road
- Fix dangerous pedestrian condition at Palmer Building corner
- Expand and activate streetscape along south side of Morristown Road
- Complete the retail triangle of Olcott Square
- Create a signature town center building on Olcott Square



- Maintain a vista from Minebrook Road and train station
- Create a point of arrival traveling north on Mt. Airy Road
- Get parking entry off Mt. Airy Road
- Provide discreet off-street loading to improve Mt. Airy Road pedestrian experience
- Maintain Palmer Building as historic memory and terminus of Anderson Hill Road
- Fix dangerous pedestrian condition at Palmer Building corner
- Expand and activate streetscape along south side of Morristown Road
- Complete the retail triangle of Olcott Square
- Create a signature town center building on Olcott Square




- Maintain a vista from Minebrook Road and train station
- Create a point of arrival traveling north on Mt. Airy Road
- Get parking entry off Mt. Airy Road
- Provide discreet off-street loading to improve Mt. Airy Road pedestrian experience
- Maintain Palmer Building as historic memory and terminus of Anderson Hill Road
- Fix dangerous pedestrian condition at Palmer Building corner
- Expand and activate streetscape along south side of Morristown Road
- Complete the retail triangle of Olcott Square
- Create a signature town center building on Olcott Square



# Historic Bernardsville & Project Precedent
























## **Proposed Design**

